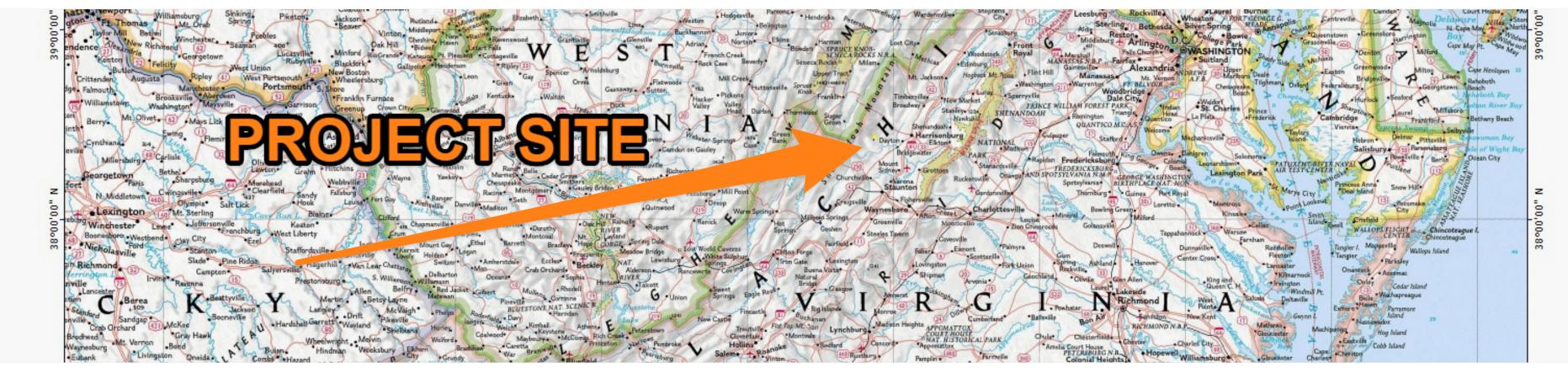
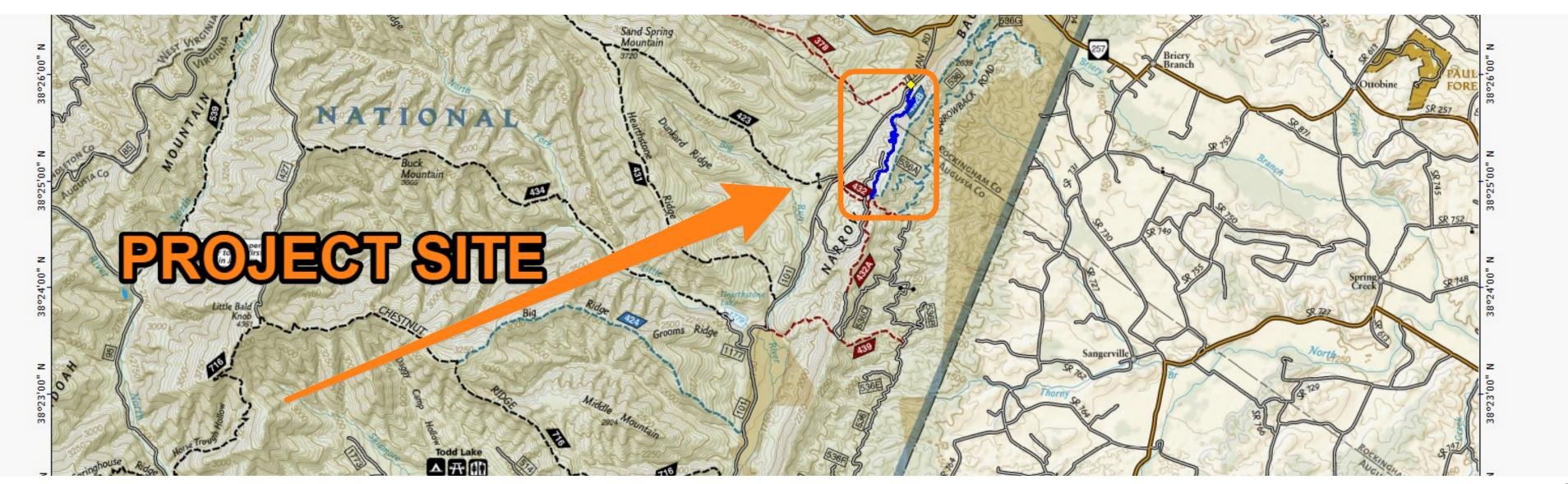
**Summary** 9 annotations on 3 pages by Kyle Lawrence



a

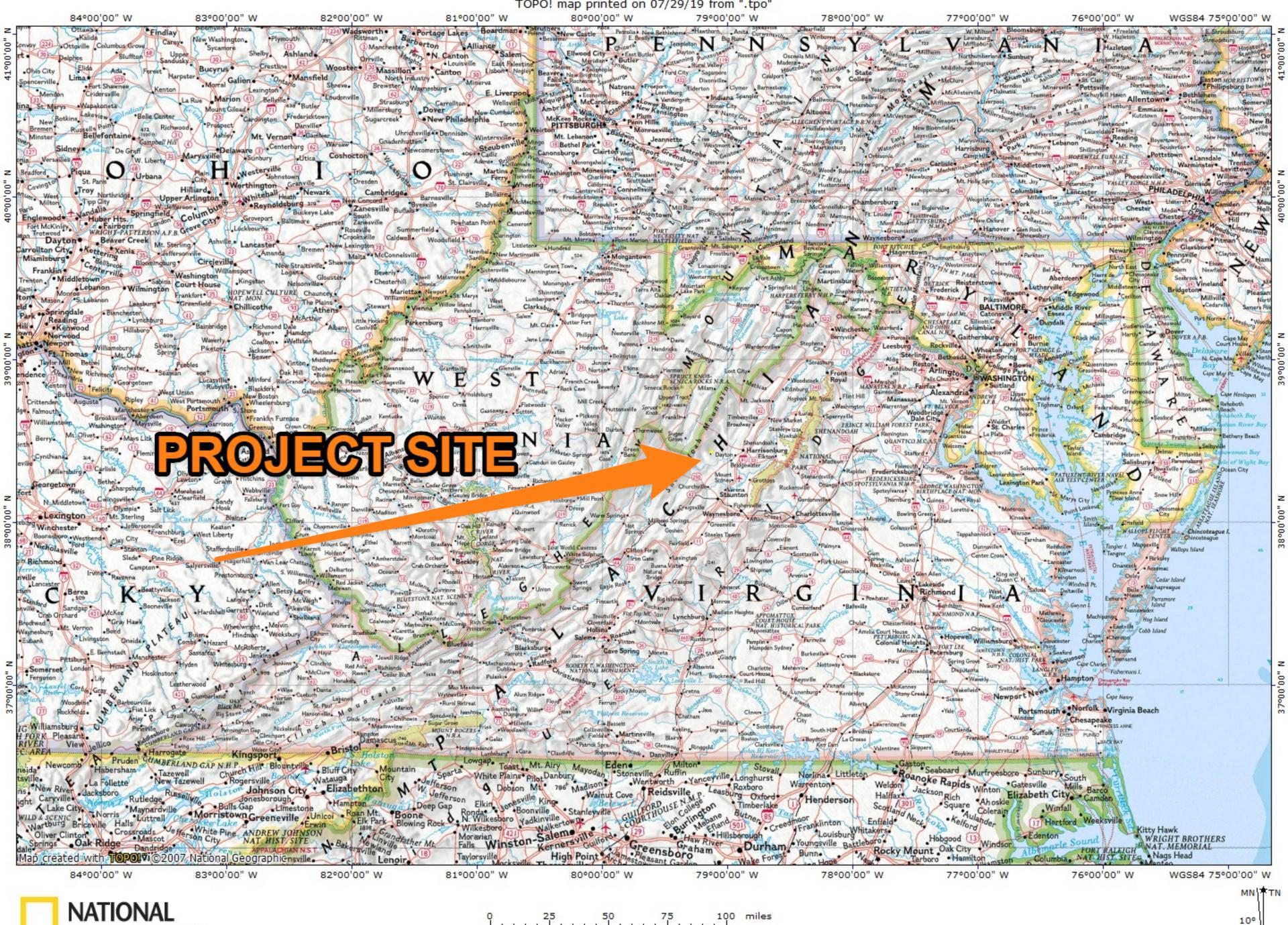
x6 x3





#1

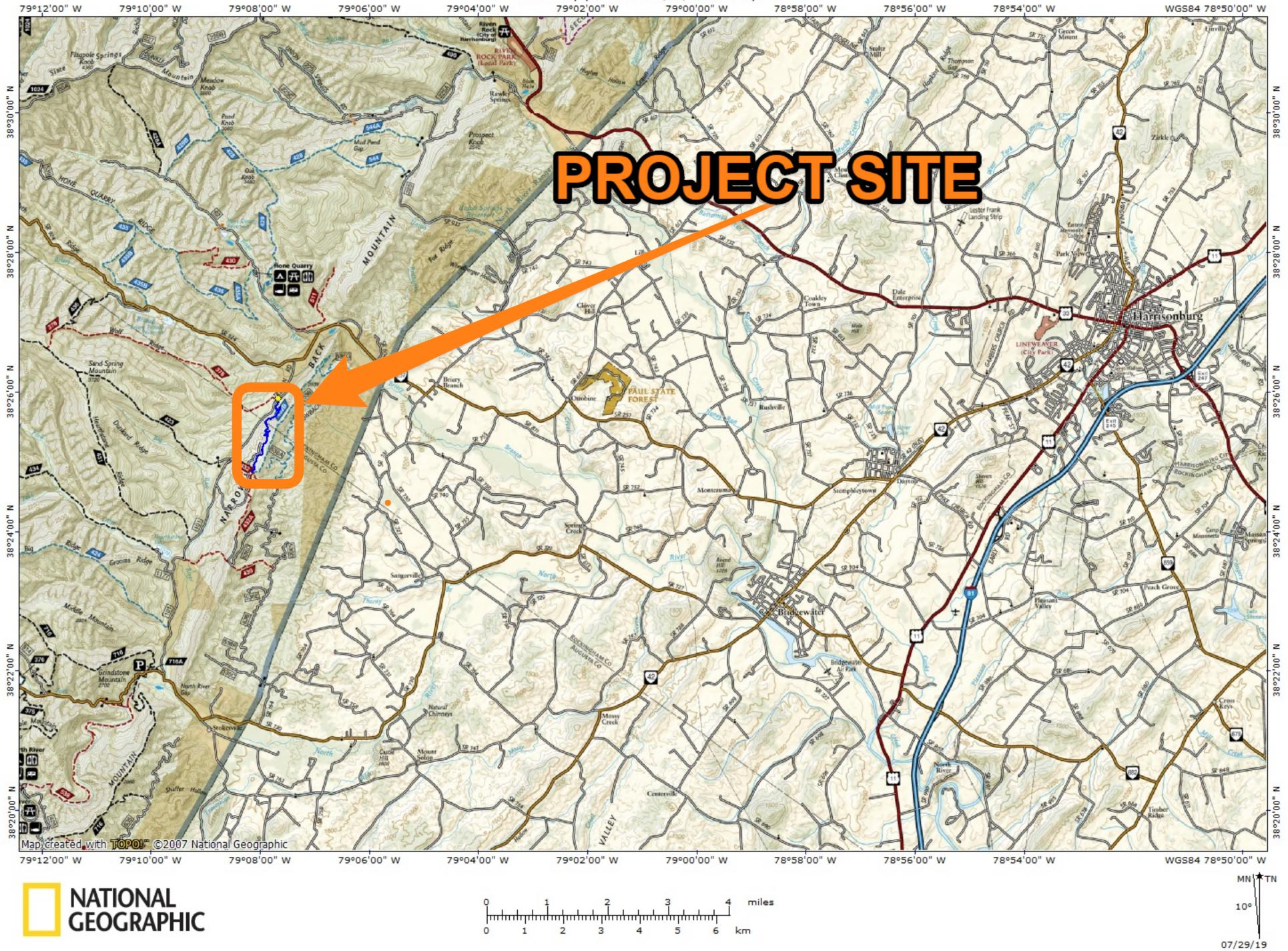
## TOPO! map printed on 07/29/19 from ".tpo"





50 75 100 125 150 km

07/29/19





TOPO! map printed on 07/29/19 from ".tpo"



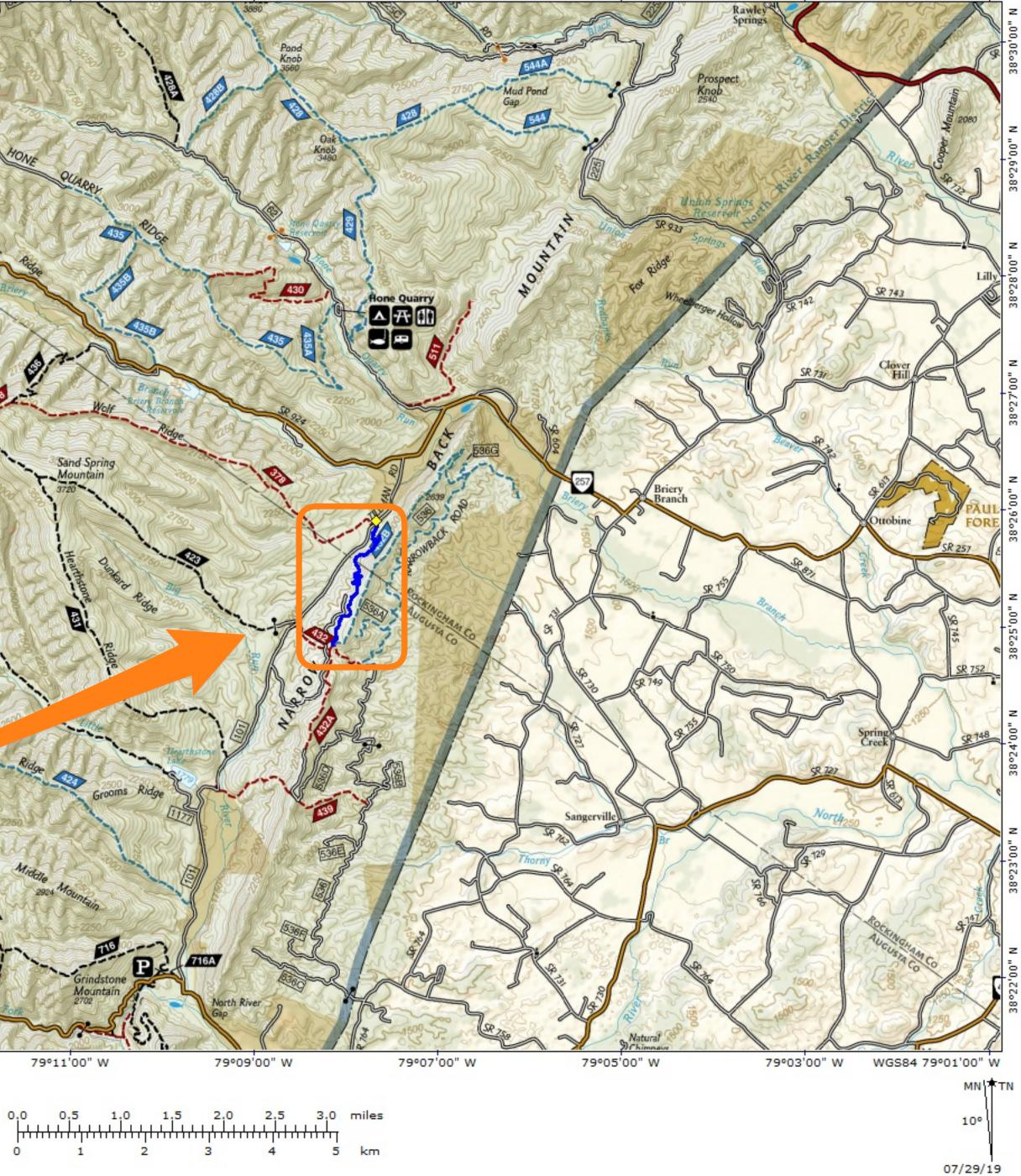


79°13'00" W



79°17'00" W

79°15'00" W



79°05'00" W

79°03'00" W

WGS84 79º01'00" W

TOPO! map printed on 07/29/19 from ".tpo"

79º07'00" W

79°09'00" W

79°11'00" W